

## ALAMO MASTER PLAN - TRAFFIC STUDY UPDATED WITH HOUSTON STREET CLOSURE

Presented by

Pape-Dawson Engineers, Inc.



#### STUDY BACKGROUND

- The Alamo Plaza closure is being reviewed in the context of an overall Downtown Transportation Study conducted in 2012 and updated in 2017.
- The purpose of the Downtown Transportation Study was to create a traffic model of all downtown streets and adjacent arterials to determine the capacity of the downtown network and the impacts of development growth and proposed street projects.
- Projects like Santa Rosa improvements, Cesar Chavez/Santa Rosa intersection improvements, Main & Soledad two-way conversion, San Pedro Creek bridges rebuild, San Pedro/Main Roundabout, South Alamo Complete Street, Commerce Complete Street, and the Broadway improvements from Houston St. to Josephine St. were included to determine impacts to the area.



#### STUDY BACKGROUND

• The study and traffic counts were updated in 2017 to review 2012 assumptions.

The closing of Alamo Plaza and Houston St. as proposed by the Alamo Master Plan were then studied in the context of this overall Downtown Transportation Study.

• The following slides are excerpts from the overall Downtown Transportation Study results.



## STUDY ALAMO TRAFFIC IN THE CONTEXT OF DOWNTOWN STREET NETWORK

Overall Downtown
Transportation
Study

- A model of all downtown streets and adjacent arterials during peak hours.
- Created in 2012 and updated in 2017

A Tool to Predict Impacts of Natural Growth & Proposed Projects

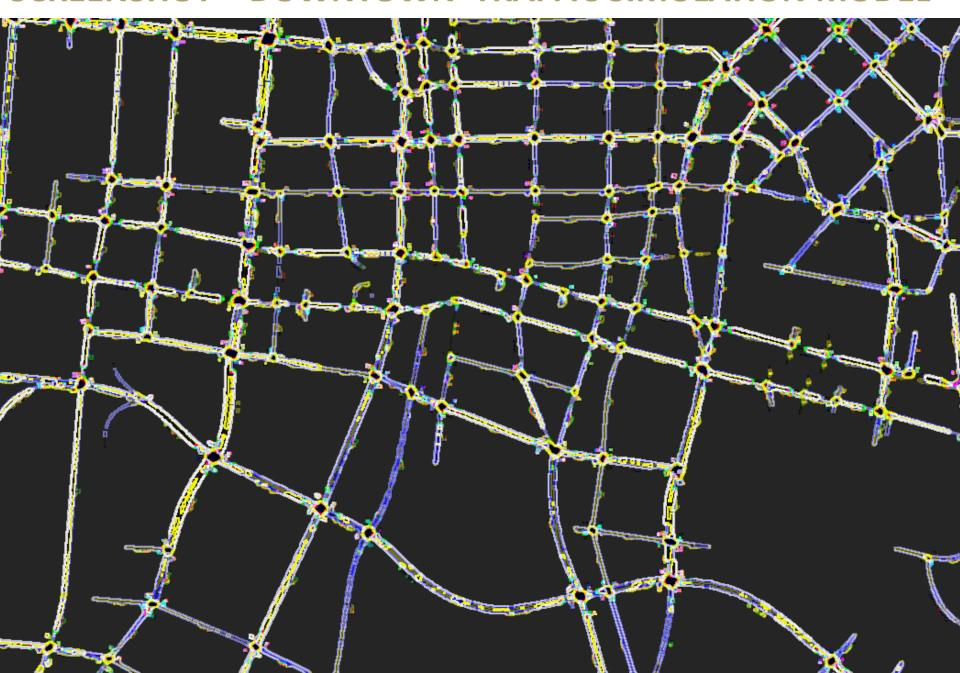
- Santa Rosa Improvements
- San Pedro Creek Bridges Rebuild
- South Alamo Complete Street
- Broadway Complete Street

Solutions for the Closure of Alamo Plaza & Houston Street

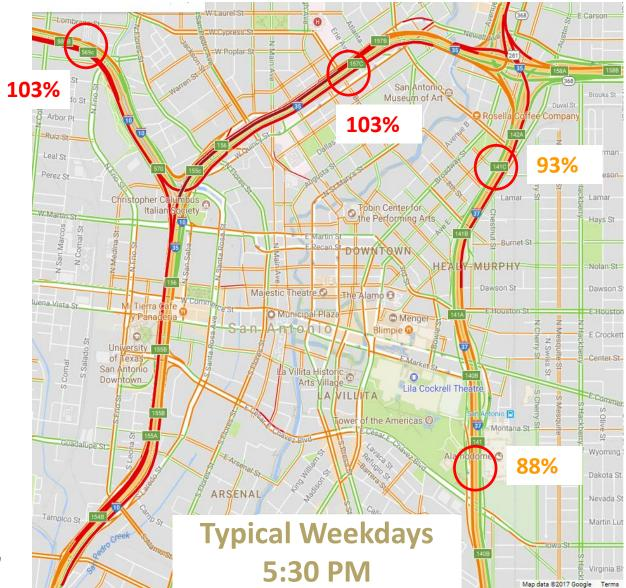
- Closures proposed by the Master Plan
- Examined in the context of overall Downtown Transportation Study
- Estimate impacts
- Provide solutions



#### SCREENSHOT – DOWNTOWN TRAFFIC SIMULATION MODEL



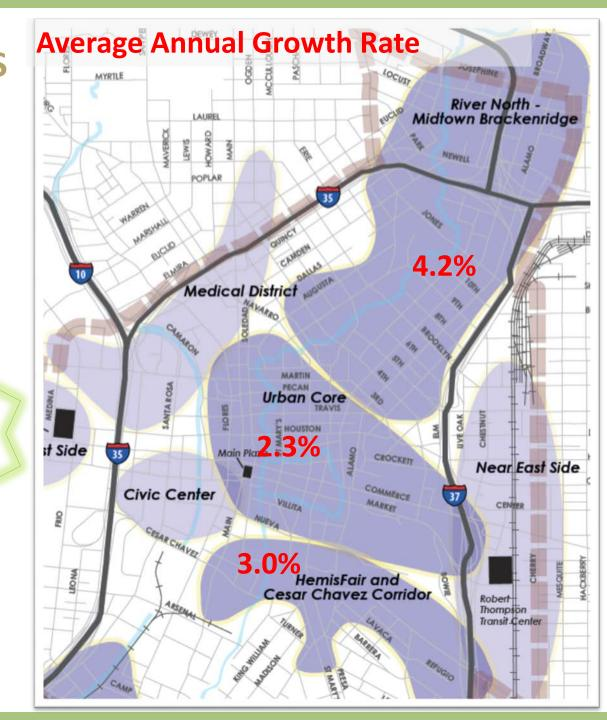
#### **EXISTING CONDITION – FREEWAYS ARE AT CAPACITY**



## TRAFFIC VOLUMES INCREASED FROM 2012

BUT NOT AS FAST AS EXPECTED

Growth is Half the Rate Projected in 2012



## 2017 DOWNTOWN ACCESS

- All Major Gateway Arterials Available Capacity
- Provides for Approximately
   15 16 More Frost Towers
   (460,000 SqFt)



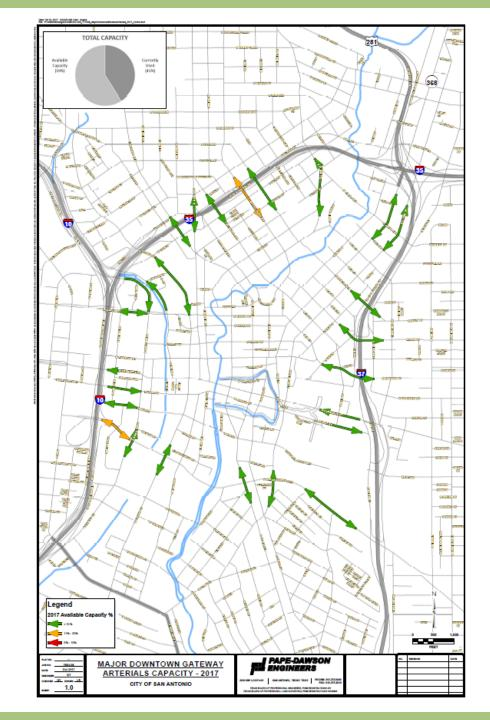
= 6 X





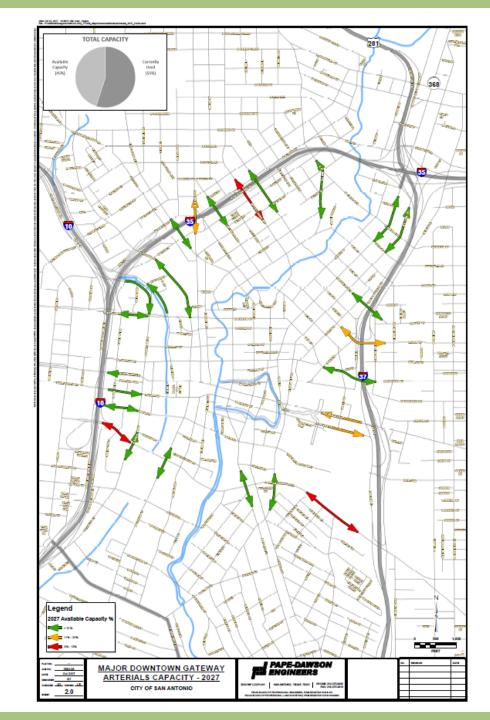
= 1,300 Apartments





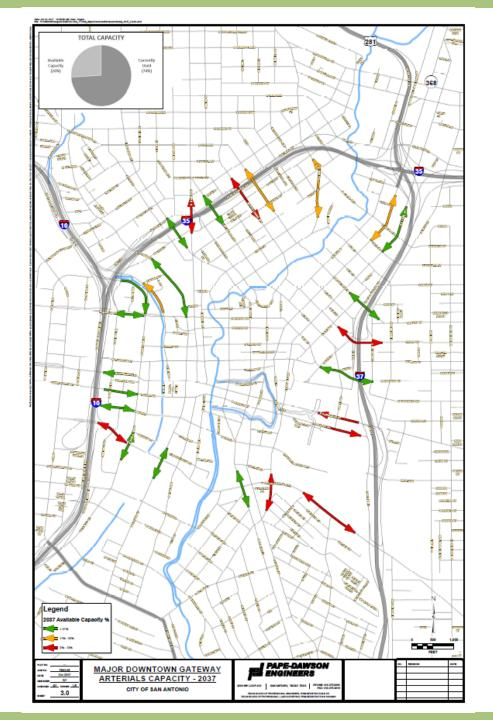
## 2027 DOWNTOWN ACCESS

- With 3.0% Annual Growth (The Average Growth Rate from 2012 to 2017)
- All Major Gateway Arterials
   Available Capacity will
   Provide for Approximately
   12 More Frost Towers in
   2027



## 2037 DOWNTOWN ACCESS

- Most Arterials will Approach
   Capacity
- Will Allow Approximately <u>7</u>
   More Frost Towers in 2037



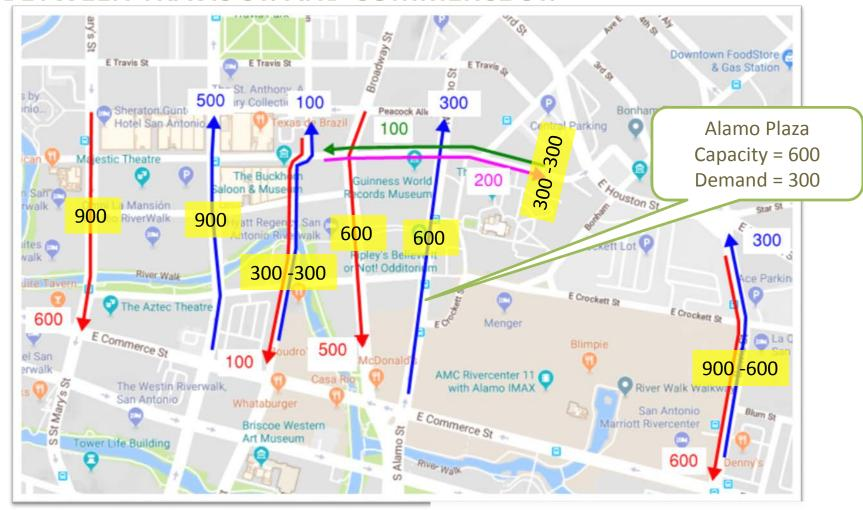


# ARTERIALS ARE CRITICAL TO DOWNTOWN DEVELOPMENT

#### More Complete Streets *IF*:

- Preserve Adequate Capacities for the Major Thoroughfares
- Improve Bottleneck Intersections on these Major Thoroughfares

## EXISTING VOLUMES AND CAPACITIES BETWEEN TRAVIS ST. AND COMMERCE ST.



100: Existing Northbound Traffic Volume

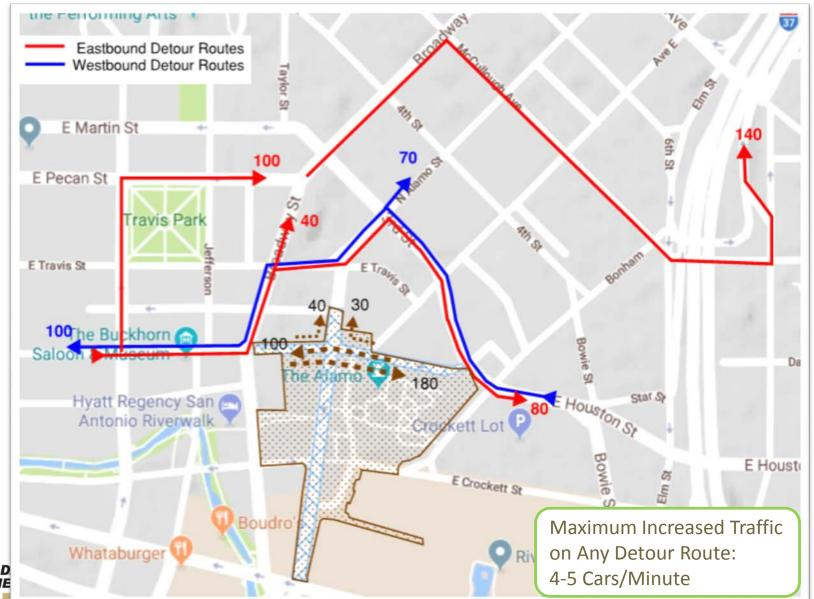
100: Existing Southbound Traffic Volume

100: Existing Street Capacity

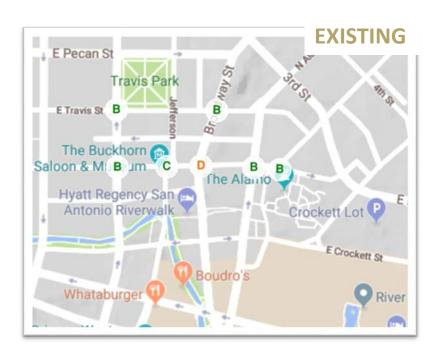
#### Between Travis and Commerce

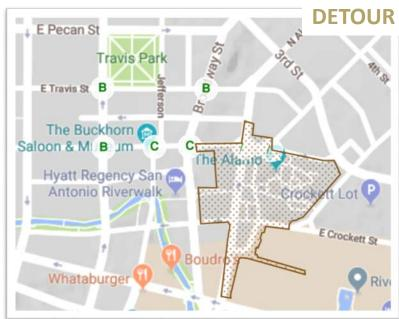
- SB Capacity = 2700 Vehicle/Hour
- SB Peak Hour Demand = 1800 Vehicle/Hour
- NB Capacity = 2400 Vehicle/Hour
- NB Peak Hour Demand = 1200 Vehicle/Hour

## DETOUR ROUTES & PEAK HOUR VOLUMES EAST & WEST – HOUSTON STREET



#### **CAPACITY & CRITICAL INTERSECTIONS LEVEL OF SERVICE**

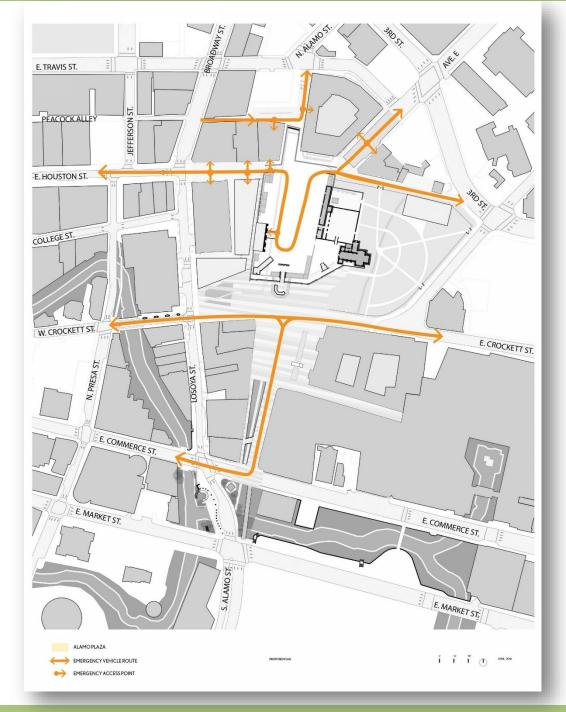




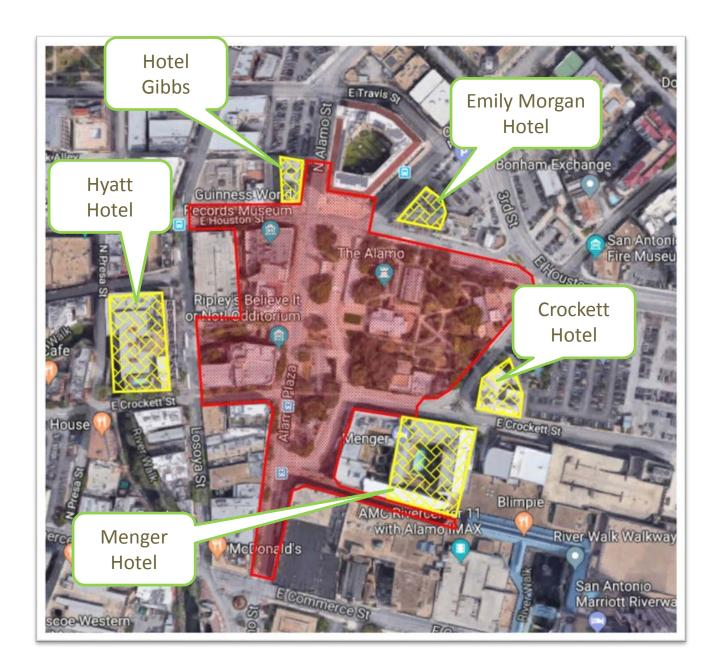
#### Closing Houston Street will

- Spread Traffic to Less Congested Streets
- Simplify Movements & Reduce Traffic in Critical Intersections
- Result in the Same or Better Level of Service

#### **EMERGENCY ACCESS**

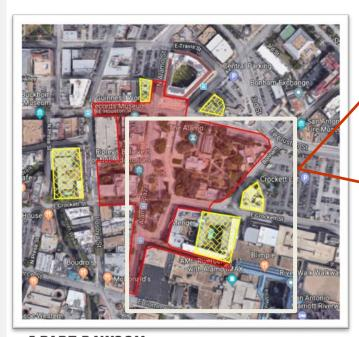


#### **HOTELS**



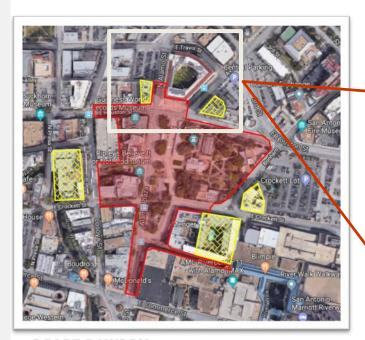
## MENGER HOTEL AND CROCKETT HOTEL CIRCULATION

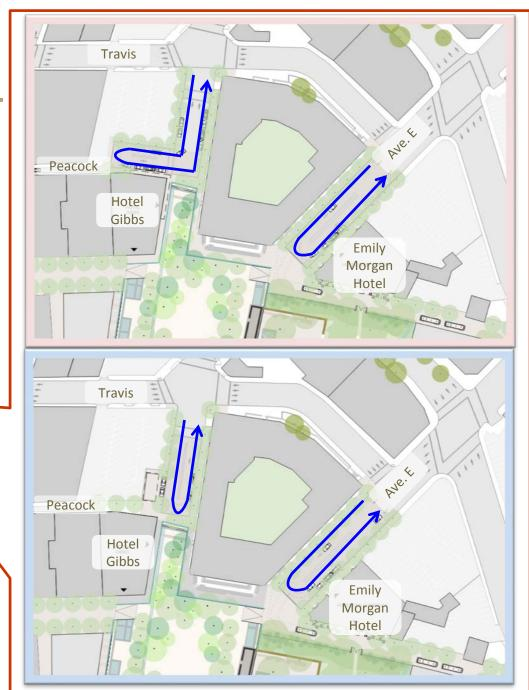
Menger Hotel





## HOTEL GIBBS AND EMILY MORGAN HOTEL CIRCULATION OPTIONS







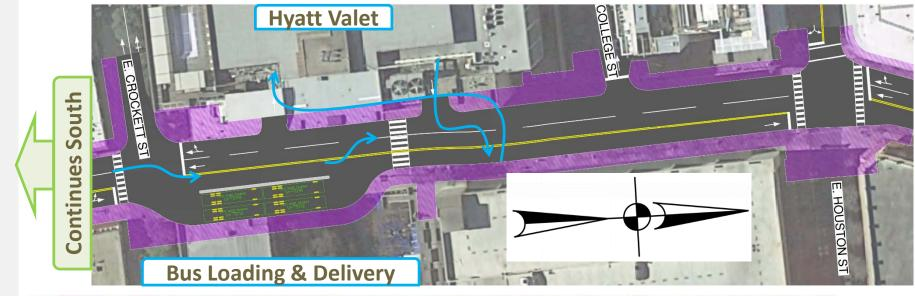
CONNECT
S. ALAMO STREET
AND
BROADWAY

Methodist Hospital Cypress St Newell Ave W Poplar St. San Antonio u's Bakery & Cafe A Much Museum of Art Baptist Me Needed North-South Corridor Lamar Hays St Greyhound: Bus Station Q Burnet St E Pecan St HEALY-MURPHY The Alamo Vall Walkway )olorosa E Crockett St S. Alamo St (Two-Way) Grand Hyatt San Antonio La Villita Historic PSAV O LA VIL Americas 0 San Antonio Montana St Alamodome 🔾

CONVERT LOSOYA TO TWO-WAY

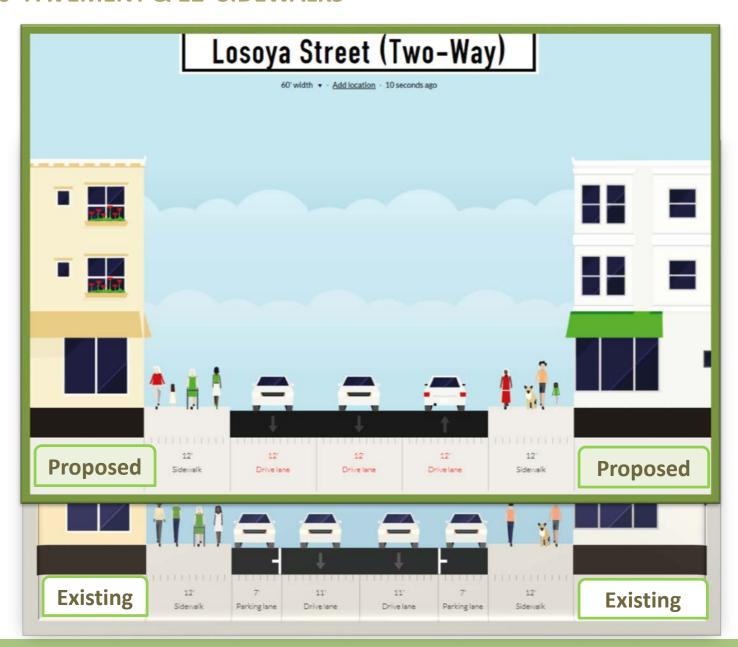
### SUFFICIENT SPACE TO MAINTAIN TWO LANES SOUTHBOUND & ADD ONE LANE NORTHBOUND

36' PAVEMENT & 12' SIDEWALK EACH SIDE

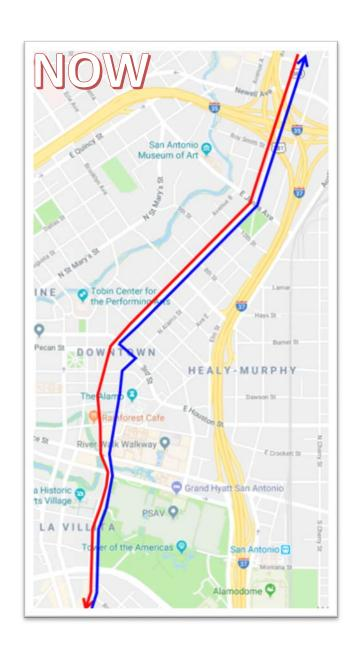


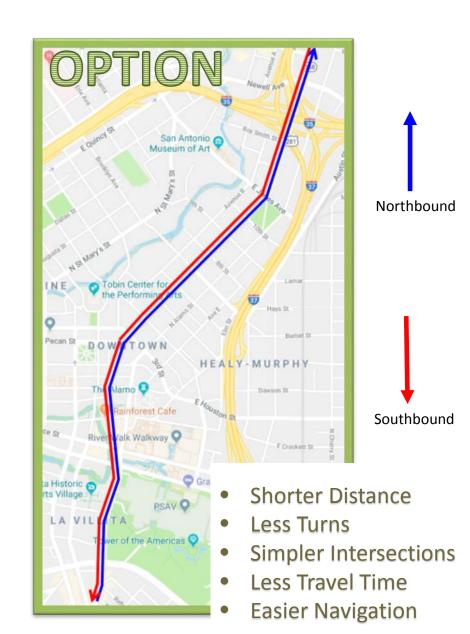


### MAINTAIN TWO LANES SOUTHBOUND & ADD ONE LANE NORTHBOUND FOR 36' PAVEMENT & 12' SIDEWALKS

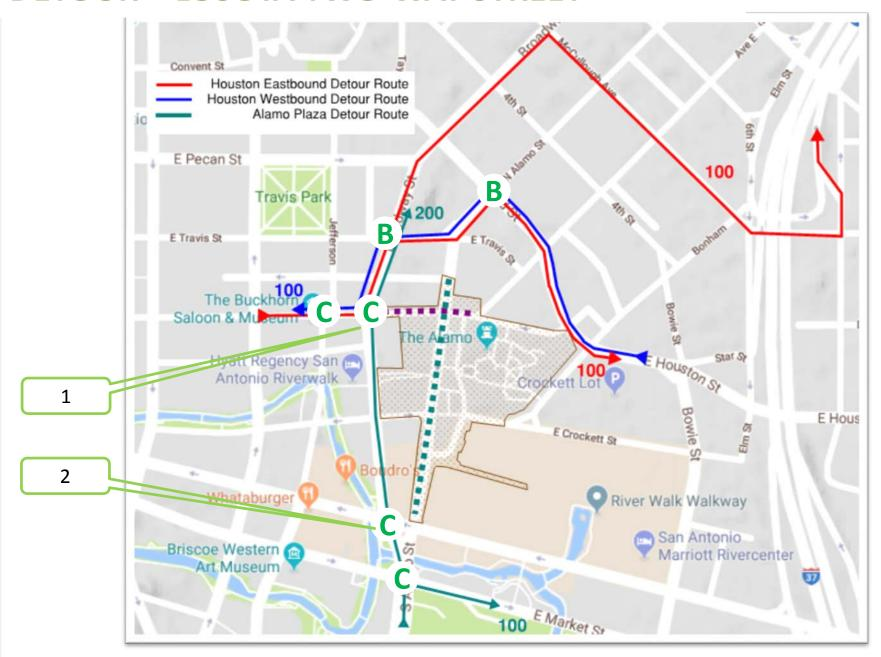


#### WHAT WILL CHANGE

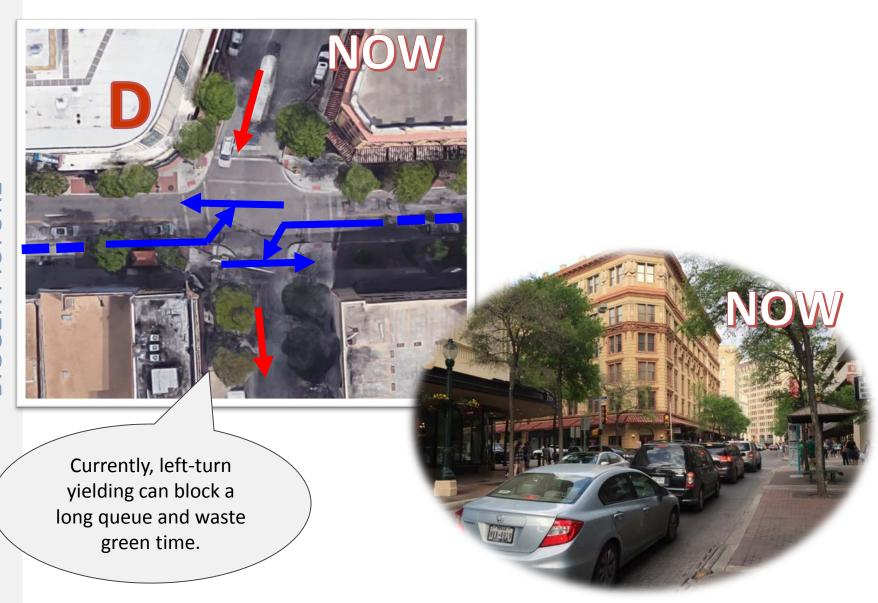




#### **DETOUR – LOSOYA TWO-WAY STREET**



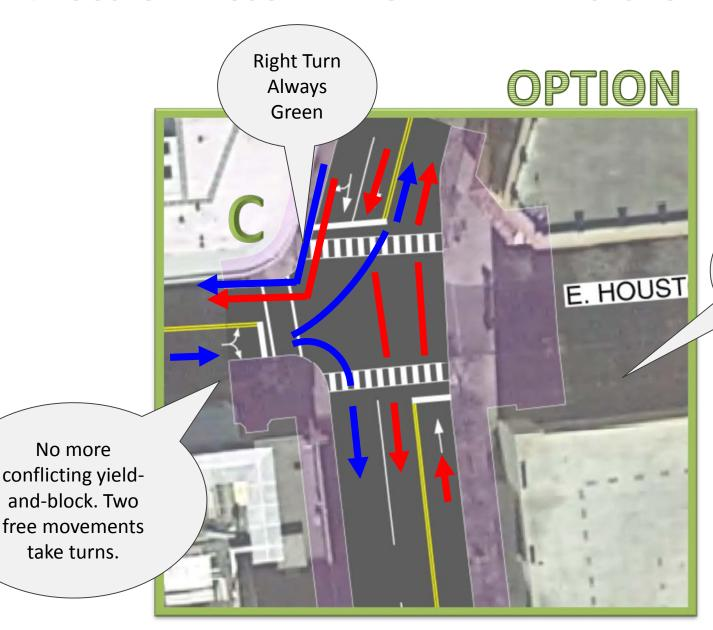
#### 1. HOUSTON - LOSOYA - BROADWAY INTERSECTION



No more

take turns.

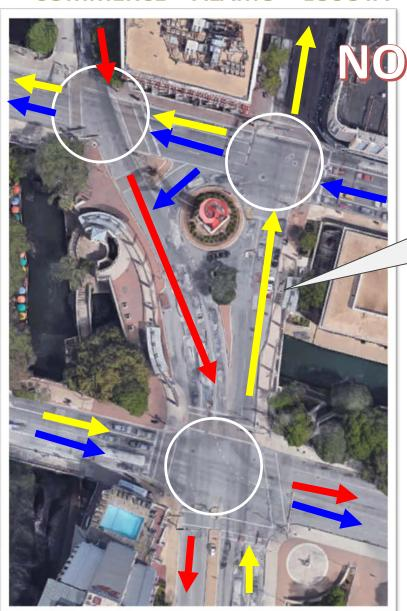
#### 1. HOUSTON - LOSOYA - BROADWAY INTERSECTION



WB Traffic

Removed

### 2. THE "TORCH" INTERSECTION SIMPLIFIED COMMERCE – ALAMO – LOSOYA - MARKET



Three clustered intersections causing more stop-and-go, more waiting, and more potential collisions.

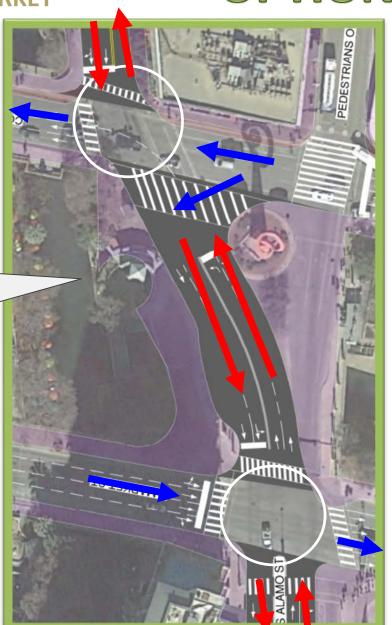
#### 2. THE "TORCH" INTERSECTION SIMPLIFIED

COMMERCE – ALAMO – LOSOYA - MARKET

OPTION

Maintain similar LOS

- Consolidates to two intersections.
- Maintains all movements.
- Simpler and more efficient.
- More intuitive for unfamiliar drivers.



#### 2. THE "TORCH" INTERSECTION SIMPLIFIED – REDUCE PEDESTRIAN CONFLICTS

mmmi

COMMERCE – ALAMO – LOSOYA - MARKET



Have to wait and cross street FOUR times just to stay on Commerce Street.

Allows for a potential dedicated pedestrian phase to eliminate conflicts between turning vehicles and crossing pedestrians.

Much easier and safer to walk.

WOO

#### **City of San Antonio**